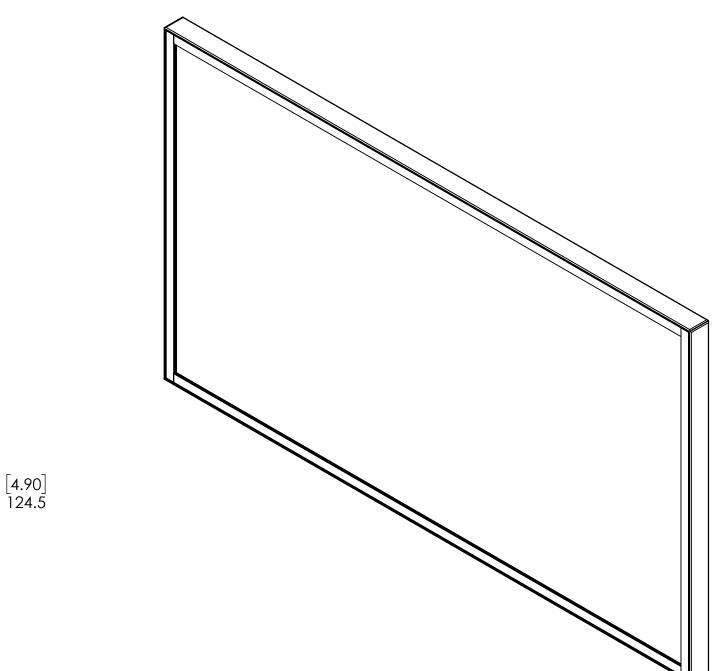
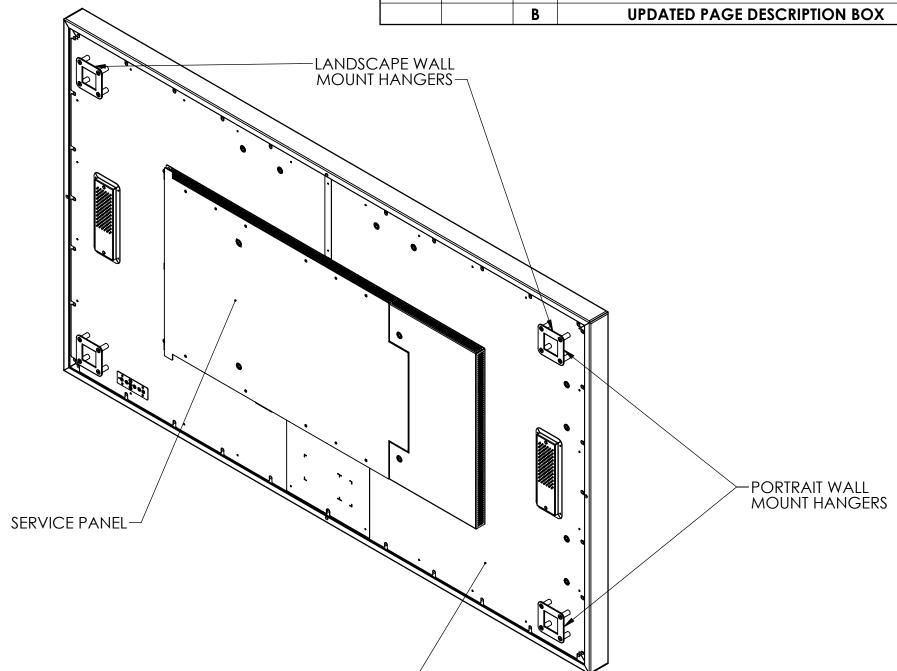
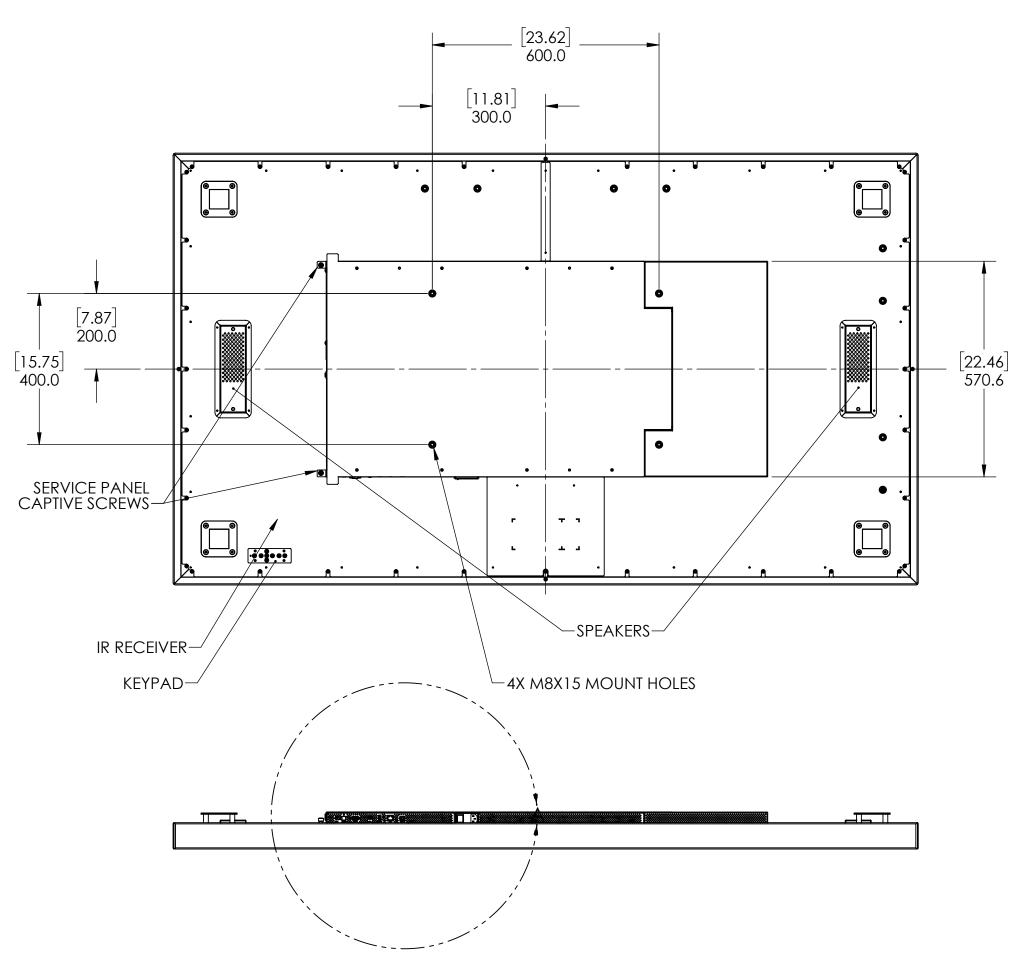


3





KEEP ALL PERFORATED AREAS



THIS DRAWING CONTAINS INFORMATION PROPRIETARY TO PLANAR SYSTEMS, INC., ANY REPRODUCTION IN PART OR WHOLE WITHOUT THE WRITTEN PERMISSION OF PLANAR SYSTEMS IS PROHIBITED. THIS DRAWING IS SUPPLIED FOR INFORMATION, IDENTIFICATION, ENGINEERING, EVALUATION, AND/OR INSPECTION PURPOSES ONLY AND MAY NOT BE USED AS BASIS FOR THE MANUFACTURING OF PRODUCTS OR THE FURNISHING OF SERVICES TO PLANAR SYSTEMS OR TO ANY THIRD PARTY UNLESS AUTHORIZED IN WRITING BY PLANAR SYSTEMS.

4

3

\downarrow	2			1							
REVISION HISTORY											
ECO	ZONE	REV.	DESCRIPTION	DATE	APPR'D						
		01	PRELIMINARY RELEASE	7/28/2016	MTS						
		Α	RELEASE	8/22/2016	MTS						
		В	UPDATED PAGE DESCRIPTION BOX	K 12/2/2016	MTS						
L	1										

A

С

1. SPECIFICATIONS SUBJECT TO CHANGE WITHOUT NOTICE. NOTES: UNLESS OTHERWISE SPECIFIED

UNLESS OTHERWISE SPECIFIED DIMENSIONS ARE IN MILLIMETERS [INCHES].		ENGR BY						
TOLERANCES:		DRAWN BY		PLANAR SYSTEMS, INC. 1195 NW COMPTON DRIVE BEAVERTON, OR 97006 USA				IVE
X= ±1	XX= ±.25	CHECKED BY			ТМ	DEAVERION	, OR 97000	03A
.X= ±.5	∠= ±1°	USED ON	TITLE					
DIMENSIONING AND TOLERANCING PER ASME Y14.5M-1994		MATERIAL	OUTLINE					
THIRD AN	GLE PROJECTION	_	SIZE	PART NO.	DRAWING NO. REV			REV
$-(\bigoplus)$		FINISH	D	-				
			SCALE	1:10	DO NOT S	CALE	1 OF 1	
4	2			1				